# Neighbourhoods in Britain

### **Richard Webber** <u>richardwebber@blueyonder.co.uk</u>

### J54 : Grey Perspective / Bungalow Retirement



Nottingham Road, Clacton on Sea, CO15 5PG



Fife Road, Herne Bay, CT6 7RE



Hazeldown Road, Teignmouth, TQ14 8QR



Haysom Close, New Milton, BH25 6PN

### **D24 : Ties of Community / Coronation Street**



Cumberland Street, Wallsend, NE28 7SB



Albert Street, Mexborough, S64 9BT



Coronation Street, Carlin How, Loftus, TS13 4DN



Elliott Street, Preston, PR1 7XN

### **A01 : Symbols of Success / Global Connections**



Belsize Park Gardens, Hampstead, NW3 4LH



Rothesay Terrace, Edinburgh, EH3 7RY



Great Pulteney Street, Bath, BA2 4BU



Pelham Street, South Kensington, SW7 2NP

# Neighbourhoods

- Recurrent
- Architecturally distinctive
- Attract similar people
- Consumer in similar ways

### C20 : Suburban Comfort / Asian Enterprise



Wakemans Hill, Colindale, NW9 0UU



Himley Crescent, Wolverhampton, WV4 5DA



The Warren, Heston, TW5 0JW



Headcorn Road, Thornton Heath, CR7 6JS

### E32 : Urban Intelligence / Dinky Developments



Lansdowne Way, High Wycombe, HP11 1TR



Lindisfarne Way, Northampton, NN4 0WG



Bullfinch Road, Nottingham, NG6 0NJ



Beechcroft Close, Manchester, M22 7XE

### K60 : Rural Isolation / Pastoral Symphony



Wern Ddu, Tyn y Groes, Conwy, LL32 8SS



Lumburn, Tavistock, PL19 8HT





### E31 : Urban Intelligence / Caring Professionals



Park Avenue, Hull, HU5 3ER



Agnes Street, Brighton, BN2 3AS



Cambridge Road, Moseley, Birmingham, B13 9U



Norman Road, Kirkstall, Leeds, LS 5 3JL

# Why are neighbourhood types so different?

 Some neighbourhoods impose dominant values





### K59 : Rural Isolation / Parochial Villagers

### Help each other?



Front Street, Langtoft, Driffield, YO25 9UA



Maysgreen Lane, Hewish, Weston-S-M, BS24 6R



Great Livermore, Bury St Edmunds, IP31 1JS



Woodend Terrace, Tebay, Cumbria, CA10 3UZ

### A07 : Symbols of Success / Semi Rural Seclusion

### **Gardening?**



Yoxall Road, Kings Bromley, DE13 7JJ



Church Road, Empingham, Oakham, LE15 8PN



The Green, Flore, Northampton, NN7 4LG



Woodside, Knutsford, WA16 8BX

### **B14 : Happy Families / In Military Quarters**

### **Golf?**



Cassino Road, Colchester, CO2 9NG



**RAF Leuchars, Leuchars, Fife, KY160JX** 



Camperdown Road, Arbroath, DD11 3EJ



RAF Shawbury, Shawbury, Salop, SY4 4DZ

### D26 : Ties of Community / South Asian Industry

### Litter?



Aberdeen Place, Bradford, BD7 2HG



Osborn Road, Sparkbrook, Birmingham, B11 1TI



Ivy Road, Luton, LU1 1DL



Edmundson Road, Blackburn, BB2 1HL

### E30 : Urban Intelligence / New Urban Colonists

### **Period Features?**



Lysia Street, Fulham, SW6 6NG



Victor Street, Teddington, TW11 8SP



Goodrich Street, East Dulwich, SE22 0ER



Duke Street, Windsor, SL4 1SH

# Neighbourhoods

- Some neighbourhoods impose dominant values
- The attraction of others is that there is no dominant set of values

### E28 : Urban Intelligence / Counter Cultural Mix



Thurlow Park Road, Tulse Hill, SE21 8JP



Cricketfield Road, Lower Clapton, E5 8NS



Melrose Avenue, Cricklewood, NW2 4JT



Caedmon Road, Holloway, N7 6DH

### E29 : Urban Intelligence / City Adventurers



West Ferry Road, Dockands, E14 8JZ



Royal Park, Clifton, Bristol, BS8 3AN



Selhurst Close, Wimbledon, SW19 6AZ



Balham High Road, Balham, SW17 7JA

### **G41 : Municipal Dependency / Families on Benefits**




Fern Road, Tipton, DY1 4DP



Newick Road, Brighton, BN1 9JN



Tamar Street, Plymouth, PL1 4PW





# Neighbourhoods

- Some neighbourhoods impose dominant values
- The attraction of others is that there is no dominant set of values
- On occasion shared values arise from common hardships

### D23 : Ties of Community / Industrial Grit



Lily Lane, Platt Bridge, Wigan, WN2 5LJ



Upper Viaduct Terrace, Crumlin, NP11 3PH



Charles Street, Rhondda, CF40 2UN



Cecil Road, Warmsworth, Doncaster, DN4 9QP

### D26 : Ties of Community / South Asian Industry



Aberdeen Place, Bradford, BD7 2HG



Osborn Road, Sparkbrook, Birmingham, B11 1TI







# At what level do neighbourhood effects operate?

- Postcode / street segment?
- Catchment of pub, school or corner shop?
- Town?
- Journey to work area?

# Neighbourhoods

 In some markets behaviour is driven by factors other than class, age, education, household composition etc

#### K58 : Rural Isolation / Greenbelt Guardians



Church Street, Staverton, Northampton, NN11 6J



Lower Stoke, Limpley Stoke, Bath, BA2 7FR



West View, Minskip, York, YO51 9HZ



Back Lane, Souldern, Bicester, Oxon, OX27 7JG

### **B14 : Happy Families / In Military Quarters**



Cassino Road, Colchester, CO2 9NG



**RAF Leuchars, Leuchars, Fife, KY160JX** 



Camperdown Road, Arbroath, DD11 3EJ



RAF Shawbury, Shawbury, Salop, SY4 4DZ

### J51 : Grey Perspectives / Sepia Memories



Marine Parade, Saltburn by Sea, TS12 1EH



Widmore Road, Bromley, BR1 3AE



Nugent Court, Dukes Rise, Crowthorne, RG45 6SJ



Bedfordbury, Covent Garden, WC2N 4BW

### E34 : Urban Intelligence / University Challenge



Elvet Hill Road, Durham, DH1 3LW



Church Road, Birmingham, B15 3SZ



Clarendon Road, Leeds, LS2 9LB



Booth Avenue, Manchester, M14 6RB

### C20 : Suburban Comfort / Asian Enterprise



Wakemans Hill, Colindale, NW9 0UU



Himley Crescent, Wolverhampton, WV4 5DA



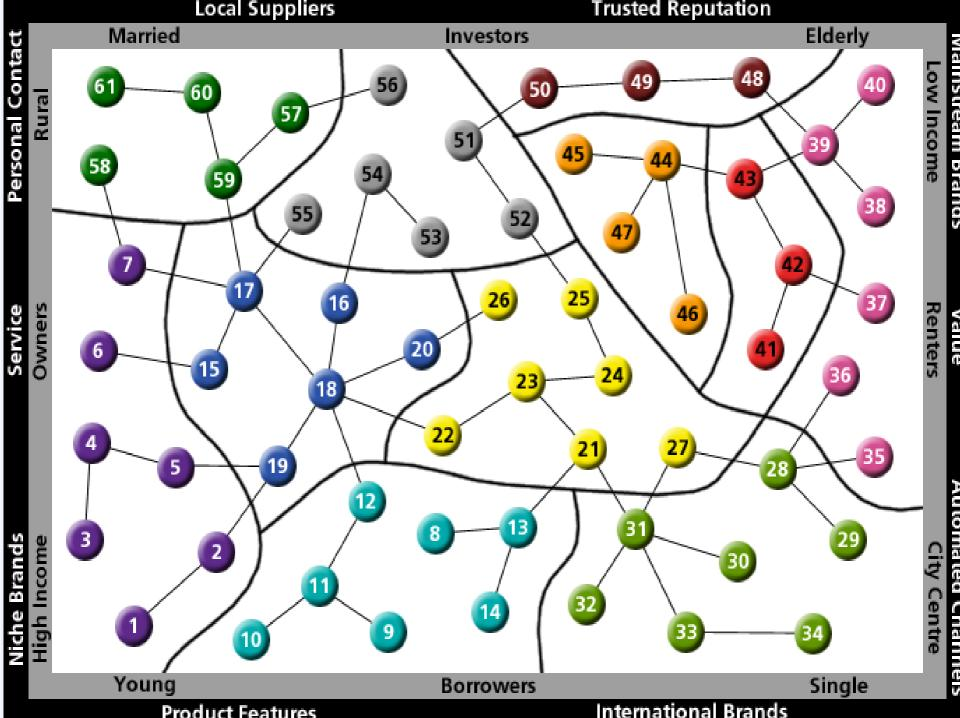
The Warren, Heston, TW5 0JW



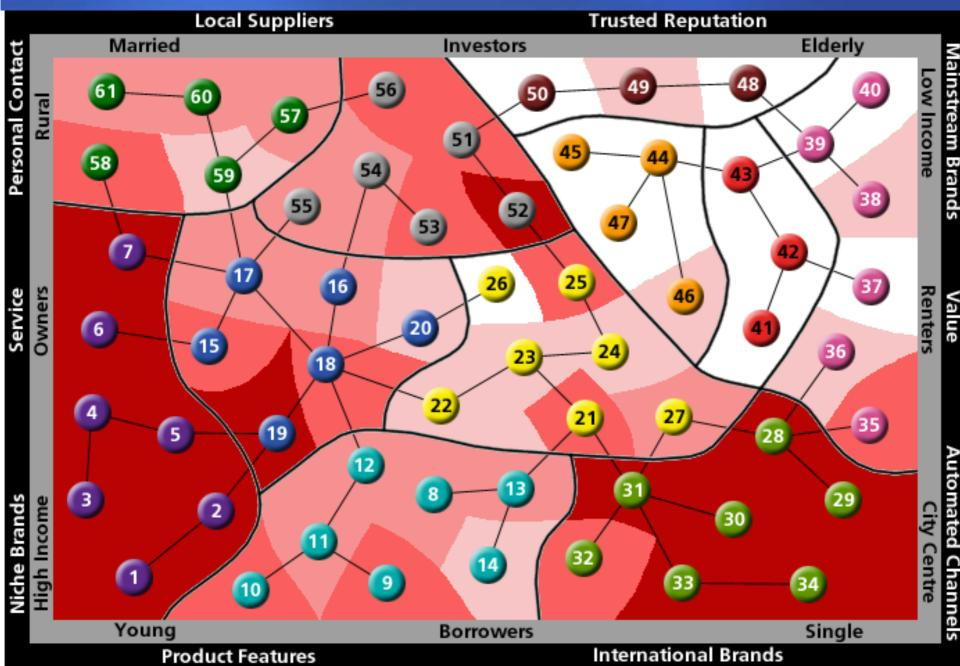
Headcorn Road, Thornton Heath, CR7 6JS

## Attitudes

- Automated vs Personal Channels
- Safety Openness to change
- Hedonism Social Responsibility
- Authenticity Veneer
- Parochial Cosmopolitan



### Theatre and the arts



# Segmentation within 'ABC1 areas'

#### **A01 : Symbols of Success / Global Connections**



Belsize Park Gardens, Hampstead, NW3 4LH



Rothesay Terrace, Edinburgh, EH3 7RY



Great Pulteney Street, Bath, BA2 4BU



Pelham Street, South Kensington, SW7 2NP

#### A02: Symbols of Success / Cultural Leadership



Dukes Avenue, Muswell Hill, N10 2PY



Great Western Road, Aberdeen, AB10 6NR



Frenchay Road, Oxford, OX2 6TG



Lammas Park Road, Ealing, W5 5JB

#### A03 : Symbols of Success / Corporate Chieftains



Uphill Road, Mill Hill, NW7 4RB



Bridge of Weir Road, Kilmacolm, PA13 4NU



Rosebery Avenue, Harpenden, AL5 2QT



Northwold Road, Bolton, BL1 5BH

#### A04 : Symbols of Success / Golden Empty Nesters



Powsland Drive, Plymouth, PL6 6AB



Back Lane, Badsworth, Pontefract, WF9 1AG



Oak Bak, Gloucester, GL4 0AZ



Victoria Road, Brookfield, Johnstone, PA5 8TZ

## **Dimensions of Status**



	Chieftains of Industry	Golden Empty Nesters	Global Connection	Cultural Leadership
Degree	199	179	300	251
Detached house	332	338	10	85
Higher Mangerial	253	209	294	224
Higher Professional	240	198	318	298
Director (Large Cpny)	1098	525	655	617
High Value Shares	1073	1072	484	698
House Value	212	156	355	212
Council Tax (Band G)	1641	830	889	1084

#### A05 : Symbols of Success / Provincial Privilege



Musters Road, West Bridgford, NG2 7DD



Third Avenue, Worthing, BN14 9NZ



Kilburn, Newport on Tay, DD6 8DE



Salutation Road, Darlington, DL3 8AS

#### A06 : Symbols of Success / High Technologists



Lowry Close, Camberley, GU47 0FJ



Heron Park, Basingstoke, RG24 8UJ



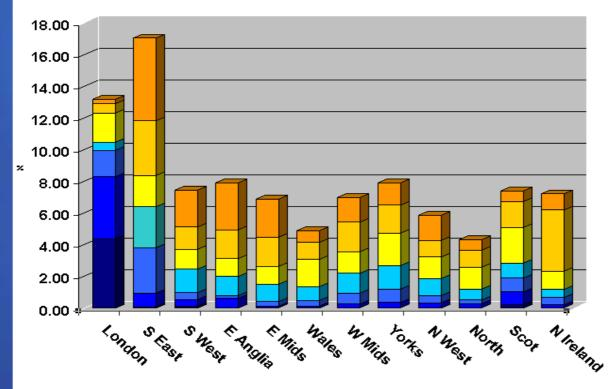
Laverock Park, Linlithgow, EH49 6AT



Furlong Way, Great Amwell, Ware, SG12 9TE

## Concentration of affluence in London and the South East

High status neighbourhoods



Semi-Rural Seclusion
High Technologists
Provincial Privilege
Golden Empty Nesters
Corporate Chieftains
Cultural Leadership
Global Connections

## Segmentation within 'Aged 65+ areas'



#### **I50 : Twilight Subsistence / Cared for Pensioners**



Heathfield Court, Kidsgrove, Stoke on Trent, ST



Eleanor Walk, Woburn, Beds, MK17 9QY



**Orchard Gardens, Wallsend, NE28 8AY** 



Milton Gardens, Wallsend, NE28 9LA

#### J54 : Grey Perspective / Bungalow Retirement



Nottingham Road, Clacton on Sea, CO15 5PG



Fife Road, Herne Bay, CT6 7RE



Hazeldown Road, Teignmouth, TQ14 8QR



Haysom Close, New Milton, BH25 6PN

#### J53 : Grey Perspectives / High Spending Elders



Church Walk, Long Melford, Sudbury, CO10 9DN



Holmwood Court, Danefield Avenue, Largs, KA3



Second Avenue, Frinton on Sea, CO13 9ER



Horseshoe Way, Brampton, Huntingdon, PE28 4

#### J55 : Grey Perspectives / Small Town Seniors



King Street, Gunnislake, Cornwall, PL18 9JS



The Avenue, Brecon, LD3 9BH



Kingsway, Burnham on Sea, TA8 1ES



Market Street, Macduff, AB44 1RJ

#### J52 : Grey Perspectives / Childfree Serenity



Dyrham, Harford Drive, Bristol, BS16 1NW



Gainsborough Square, Bexleyheath, DA6 8BU



Greenhill Court, Dene Road, Northwood, HA6 2D



#### J56 : Grey Perspectives / Tourist Attendants



Queens Parade, Scarborough, YO12 7JB



South Parade, Budleigh Salterton, EX9 6NR



Mermaid Street, Rye, TN31 7EU

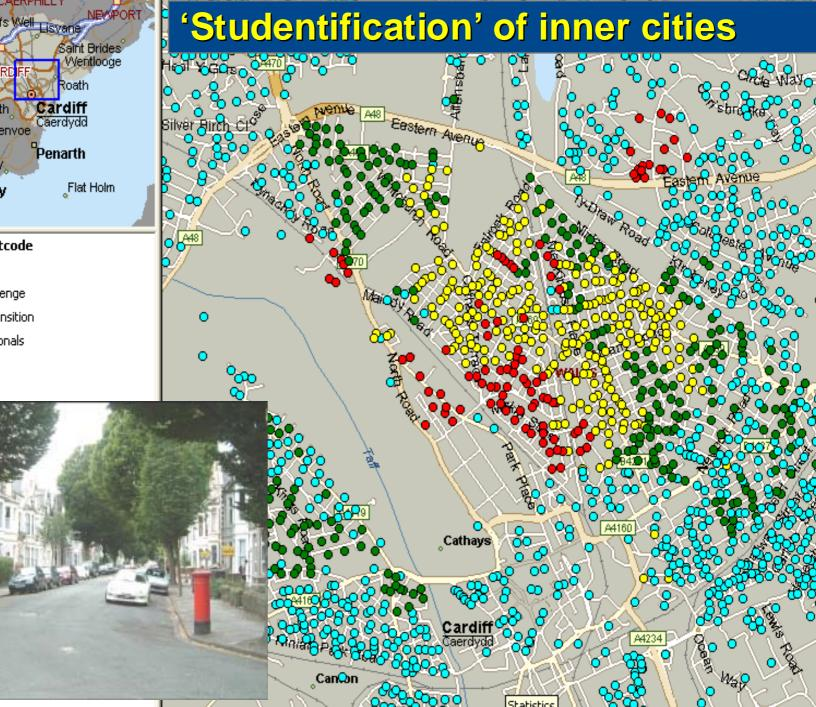


Fassiefern Road, Fort William, PH33 6BD



#### Proposed by Postcode

- others 0
- University Challenge
- Town Gown Transition 0
- Caring Professionals
- others  $\circ$



06

#### E34 : Urban Intelligence / University Challenge



Elvet Hill Road, Durham, DH1 3LW



Church Road, Birmingham, B15 3SZ



Clarendon Road, Leeds, LS2 9LB



Booth Avenue, Manchester, M14 6RB

#### E33 : Urban Intelligence / Town Gown Transition



Connaught Road, Cardiff, CF24 3PT



Meadow Place, Edinburgh, EH9 1JZ



Staverton Road, Oxford, OX2 6XJ



Warwick Street, Lenton, Nottingham, NG7 2PJ

#### E31 : Urban Intelligence / Caring Professionals



Park Avenue, Hull, HU5 3ER



Agnes Street, Brighton, BN2 3AS

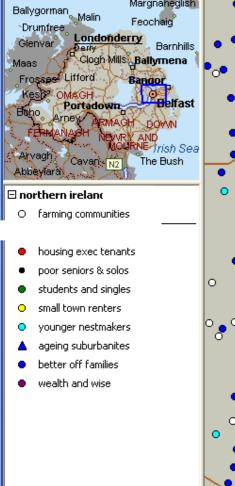


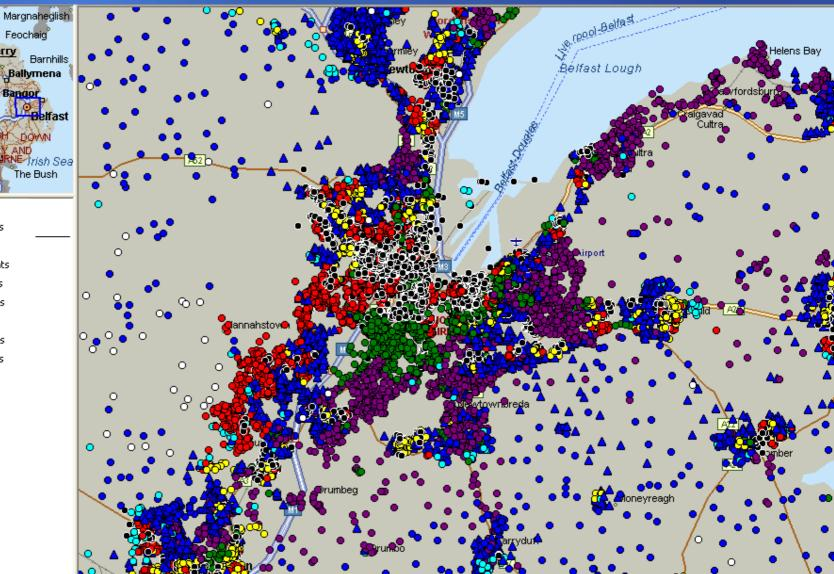
Cambridge Road, Moseley, Birmingham, B13 9U

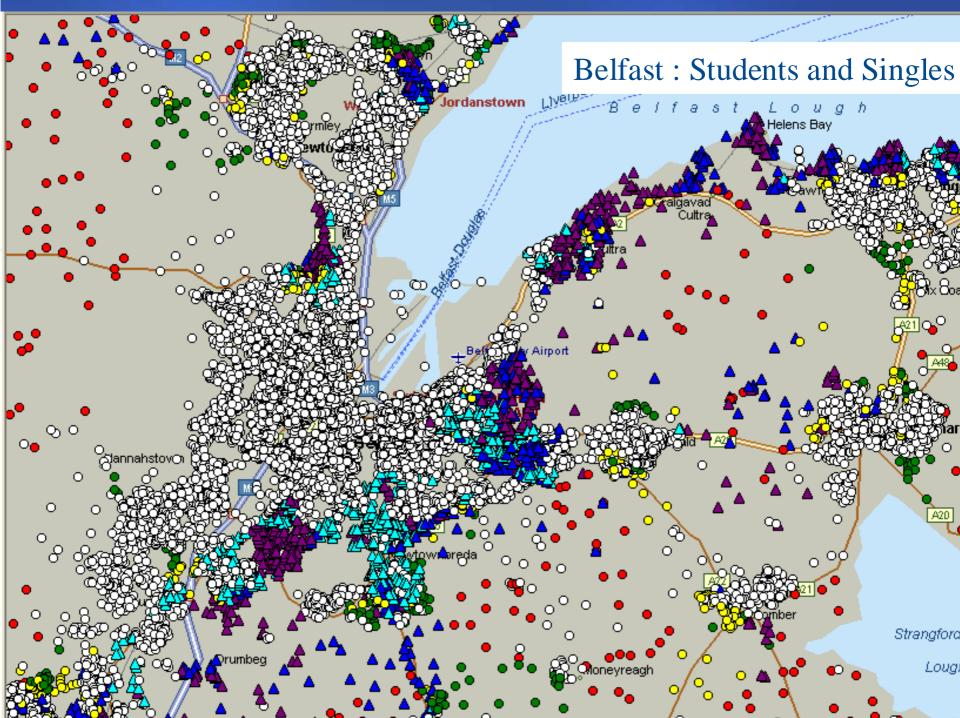


Norman Road, Kirkstall, Leeds, LS 5 3JL

### Neighbourhoods do clump.....







### Neighbourhoods in High Wycombe

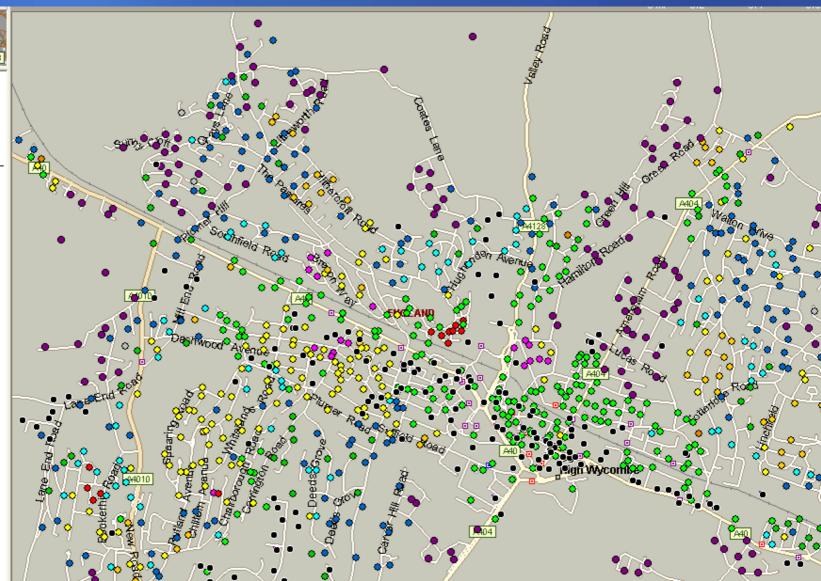


#### Type of Postcode

- non residential
- Rural Isolation
- Grey Perspectives
- Twilight Subsistence

#### 🗆 Group by Postcode

- Blue Collar Enterprise
- Municipal Dependency
- Welfare Borderline
- Urban Intelligence
- Ties of Community
- Suburban Comfort
- Happy Families
- Symbols of Success



## ....but don't respect admin or postal boundaries

#### Mosaic by Postcode

Twilight Subsistence
Municipal Dependency
Welfare Borderline
University Challenge
Town Gown Transition
Victorian Villas
Settled Minorities

